

PARAPET WALL 0.90

R.C.C.ROOF

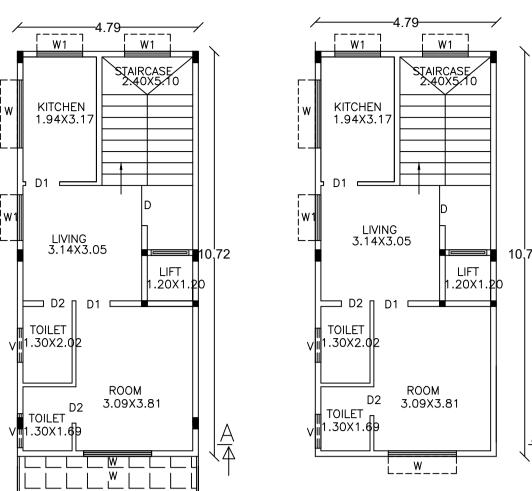
**VENTILATOR-**

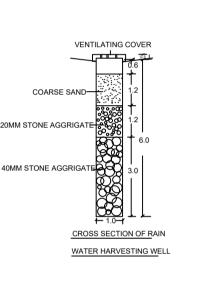
0.15 C.C.B. W<del>AL</del>

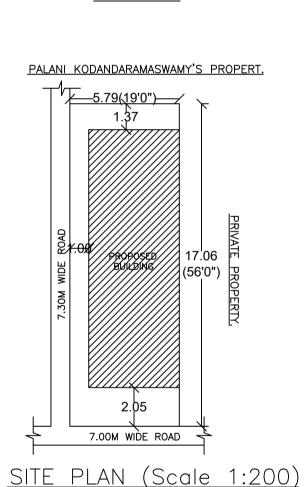
CHEJJA—

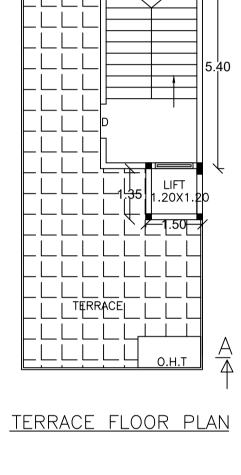
FOUNDATION AS PER

SOIL CONDITION SECTION ON AA









FIRST FLOOR PLAN

# SECOND FLOOR PLAN

workers Welfare Board".

f construction workers in the labour camps / construction sites. 2.List of children of workers shall be furnished by the builder / contractor to the Labour Department

5.BBMP will not be responsible for any dispute that may arise in respect of property in question. 6.In case if the documents submitted in respect of property in question is found to be false or fabricated, the plan sanctioned stands cancelled automatically and legal action will be initiated.

UnitBUA Table for Block :A (RESI)

FLOOR	Name	UnitBUA Type	UnitBUA Area	Carpet Area	No. of Rooms	No. of Tenement
GROUND FLOOR PLAN	SPLIT 1	FLAT	63.90	44.69	5	1
FIRST FLOOR PLAN	SPLIT 2	FLAT	49.90	33.79	5	1
SECOND FLOOR PLAN	SPLIT 3	FLAT	49.90	33.79	5	1
Total:	-	-	163.70	112.27	15	3

### Block :A (RESI)

ELEVATION

Floor Name	Total Built Up Area (Sq.mt.)		Deductions (	Area in Sq.mt.)		Proposed FAR Area (Sq.mt.)	Total FAR Area	Tnmt (No.)
	, , ,	StairCase	Lift	Lift Machine	Parking	Resi.	(Sq.mt.)	
Terrace Floor	18.05	16.61	0.00	1.44	0.00	0.00	0.00	00
Second Floor	51.34	0.00	1.44	0.00	0.00	49.90	49.90	01
First Floor	51.34	0.00	1.44	0.00	0.00	49.90	49.90	01
Ground Floor	65.34	0.00	1.44	0.00	0.00	63.90	63.90	01
Stilt Floor	65.34	0.00	1.44	0.00	58.14	0.00	5.76	00
Total:	251.41	16.61	5.76	1.44	58.14	163.70	169.46	03
Total Number of Same Blocks :	1							
Total:	251.41	16.61	5.76	1.44	58.14	163.70	169.46	03

### SCHEDULE OF JOINERY:

BLOCK NAME	NAME	LENGTH	HEIGHT	NOS
A (RESI)	D2	0.76	2.10	06
A (RESI)	D1	0.90	2.10	07
A (RESI)	D	1.06	2.10	03

### SCHEDULE OF JOINERY:

BLOCK NAME	NAME	LENGTH	HEIGHT	NOS
A (RESI)	W3	0.90	1.20	06
A (RESI)	W1	1.21	1.20	11
A (RESI)	W	1.80	1.20	07

## Required Parking(Table 7a)

Block USE/SUBUSE Details

Block Use

Residential

**Block Name** 

A (RESI)

Block	Туре	Cubling	Area	Units		Car					
Name	Type	SubUse	Subose	Subose	Subose	(Sq.mt.)	Reqd.	Prop.	Reqd./Unit	Reqd.	Prop.
A (RESI)	Residential	Plotted Resi development	50 - 225	1	-	1	1	-			
	Total :		-	1	-	-	1	2			

Block SubUse

Plotted Resi

development

Block Structure

Bldg upto 11.5 mt. Ht.

### Parking Check (Table 7b)

Vehicle Type	Re	qd.	Achieved		
verlicie Type	No.	Area (Sq.mt.)	No.	Area (Sq.mt.)	
Car	1	13.75	2	27.50	
Total Car	1	13.75	2	27.50	
TwoWheeler	-	13.75	0	0.00	
Other Parking	-	-	-	30.64	
Total		27.50		58.14	

### FAR &Tenement Details

Block	No. of Same Bldg	I I I I ΔrΔa I	D	Deductions (Area in Sq.mt.)				Total FAR Area (Sg.mt.)	Tnmt (No.)
	-		StairCase	Lift	Lift Machine	Parking	Resi.	(Sq.IIII.)	
A (RESI)	1	251.41	16.61	5.76	1.44	58.14	163.70	169.46	03
Grand Total:	1	251.41	16.61	5.76	1.44	58.14	163.70	169.46	3.00

#### Approval Condition:

#### This Plan Sanction is issued subject to the following conditions

1. Sanction is accorded for the Residential Building at 31, (OLD NO-12), NO-31, (OLD NO-12) , PALANI MUDDILAR ROAD, ULSOOR, WARD NO-90, BANGALORE, PID NO-81-23-31., Bangalore. a).Consist of 1Stilt + 1Ground + 2 only.

2. Sanction is accorded for Residential use only. The use of the building shall not be deviated to any

3.58.14 area reserved for car parking shall not be converted for any other purpose. 4. Development charges towards increasing the capacity of water supply, sanitary and power main has to be paid to BWSSB and BESCOM if any.

5. Necessary ducts for running telephone cables, cubicles at ground level for postal services & space for dumping garbage within the premises shall be provided.

6. The applicant shall INSURE all workmen involved in the construction work against any accident / untoward incidents arising during the time of construction.

7. The applicant shall not stock any building materials / debris on footpath or on roads or on drains. The debris shall be removed and transported to near by dumping yard. 8. The applicant shall maintain during construction such barricading as considered necessary to prevent dust, debris & other materials endangering the safety of people / structures etc. in

9. The applicant shall plant at least two trees in the premises.

10.Permission shall be obtained from forest department for cutting trees before the commencement of the work.

11.License and approved plans shall be posted in a conspicuous place of the licensed premises. The building license and the copies of sanctioned plans with specifications shall be mounted on a frame and displayed and they shall be made available during inspections. 12.If any owner / builder contravenes the provisions of Building Bye-laws and rules in force, the

Architect / Engineer / Supervisor will be informed by the Authority in the first instance, warned in the second instance and cancel the registration if the same is repeated for the third time. 13. Technical personnel, applicant or owner as the case may be shall strictly adhere to the duties and responsibilities specified in Schedule - IV (Bye-law No. 3.6) under sub section IV-8 (e) to (k). 14. The building shall be constructed under the supervision of a registered structural engineer. 15.On completion of foundation or footings before erection of walls on the foundation and in the case

of columnar structure before erecting the columns "COMMENCEMENT CERTIFICATE" shall be obtained. 16.Drinking water supplied by BWSSB should not be used for the construction activity of the building. 17. The applicant shall ensure that the Rain Water Harvesting Structures are provided & maintained in good repair for storage of water for non potable purposes or recharge of ground water at all times having a minimum total capacity mentioned in the Bye-law 32(a).

18.If any owner / builder contravenes the provisions of Building Bye-laws and rules in force, the authority will inform the same to the concerned registered Architect / Engineers / Supervisor in the first instance, warn in the second instance and cancel the registration of the professional if the same

19. The Builder / Contractor / Professional responsible for supervision of work shall not shall not materially and structurally deviate the construction from the sanctioned plan, without previous approval of the authority. They shall explain to the owner s about the risk involved in contravention of the provisions of the Act, Rules, Bye-laws, Zoning Regulations, Standing Orders and Policy Orders of

20.In case of any false information, misrepresentation of facts, or pending court cases, the plan sanction is deemed cancelled.

Special Condition as per Labour Department of Government of Karnataka vide ADDENDUM (HosadaagiHoodike) Letter No. LD/95/LET/2013, dated: 01-04-2013:

Applicant / Builder / Owner / Contractor and the construction workers working in the construction site with the "Karnataka Building and Other Construction workers Welfare Board"should be strictly adhered to

2. The Applicant / Builder / Owner / Contractor should submit the Registration of establishment and list of construction workers engaged at the time of issue of Commencement Certificate. A copy of the same shall also be submitted to the concerned local Engineer in order to inspect the establishment and ensure the registration of establishment and workers working at construction site or work place. 3. The Applicant / Builder / Owner / Contractor shall also inform the changes if any of the list of

4.At any point of time No Applicant / Builder / Owner / Contractor shall engage a construction worker in his site or work place who is not registered with the "Karnataka Building and Other Construction

1.Accommodation shall be provided for setting up of schools for imparting education to the children o

3. Employment of child labour in the construction activities strictly prohibited.

4. Obtaining NOC from the Labour Department before commencing the construction work is a must.

FLOOR	Name	UnitBUA Type	UnitBUA Area	Carpet Area	No. of Rooms	No. of Tenement
GROUND FLOOR PLAN	SPLIT 1	FLAT	63.90	44.69	5	1
FIRST FLOOR PLAN	SPLIT 2	FLAT	49.90	33.79	5	1
SECOND FLOOR PLAN	SPLIT 3	FLAT	49.90	33.79	5	1
Total:	-	-	163.70	112.27	15	3

## **COLOR INDEX**

PLOT BOUNDARY ABUTTING ROAD

> PROPOSED WORK (COVERAGE AREA) EXISTING (To be retained)

EXISTING (To be demolished)

AREA STATEMENT (BBMP)	VERSION NO.: 1.0.11		
AREA STATEMENT (BBMF)	VERSION DATE: 01/11/2018		
PROJECT DETAIL:			
Authority: BBMP	Plot Use: Residential		
Inward_No: BBMP/Ad.Com./EST/1321/19-20	Plot SubUse: Plotted Resi development		
Application Type: Suvarna Parvangi	Land Use Zone: Residential (Main)		
Proposal Type: Building Permission	Plot/Sub Plot No.: 31, (OLD NO-12)		
Nature of Sanction: New	Khata No. (As per Khata Extract): 31, (OLD	NO-12)	
Location: Ring-II	PID No. (As per Khata Extract): 81-23-31		
Building Line Specified as per Z.R: NA	Locality / Street of the property: NO-31, (OI ROAD, ULSOOR, WARD NO-90, BANGAL		
Zone: East			
Ward: Ward-090			
Planning District: 206-Indiranagar			
AREA DETAILS:	·	SQ.MT.	
AREA OF PLOT (Minimum)	(A)	98.78	
NET AREA OF PLOT	(A-Deductions)	98.78	
COVERAGE CHECK	·		
Permissible Coverage area (7	5.00 %)	74.08	
Proposed Coverage Area (66.	14 %)	65.34	
Achieved Net coverage area (	(66.14 % )	65.3	
Balance coverage area left ( 8	3.85 % )	8.74	
FAR CHECK			
Permissible F.A.R. as per zon	ing regulation 2015 ( 1.75 )	172.86	
Additional F.A.R within Ring I	and II ( for amalgamated plot - )	0.00	
Allowable TDR Area (60% of	Perm.FAR )	0.00	
Premium FAR for Plot within I	mpact Zone ( - )	0.00	
Total Perm. FAR area ( 1.75 )		172.86	
Residential FAR (96.60%)		163.70	
Proposed FAR Area		169.46	
Achieved Net FAR Area ( 1.72	2)	169.46	
Balance FAR Area ( 0.03 )		3.40	
BUILT UP AREA CHECK		•	
Proposed BuiltUp Area		251.41	
Achieved BuiltUp Area		251.41	

#### Approval Date: 01/13/2020 6:10:42 PM

#### Payment Details

Sr No.	Challan Number	Receipt Number	Amount (INR)	Payment Mode	Transaction Number	Payment Date	Remark
	Hamber	Talliboi			Hambon		
1	BBMP/33901/CH/19-20	BBMP/33901/CH/19-20	1420.09	Online	9589293219	12/31/2019	
1	BBIVIP/33901/CH/19-20	DDIVIP/33901/CH/19-20	1420.09	Online	9509295219	1:50:01 PM	-
	No.	Head			Amount (INR)	Remark	
	1	Scrutiny Fee			1420.09		

OWNER / GPA HOLDER'S SIGNATURE

OWNER'S ADDRESS WITH ID NUMBER & CONTACT NUMBER: Sri. RAMKUMAR.S. NO-31, (OLD NO-12),

PALANI MUDDILAR ROAD, ULSOOR, WARD

NO-90, BANGALORE, PID NO-81-23-31.



ARCHITECT/ENGINEER /SUPERVISOR 'S SIGNATURE K.S. Prasanna Kumar Sri Sai Enterprises/No.

3309, 1st Main Road, Opp More Retail

Gayathri Nagar BCC/BL-3.2.3/E-1260/

PROJECT TITLE:

PLAN SHOWING THE PROPOSED RESIDENTIAL BUILDING AT SITE NO-31, (OLD NO-12), PALANI MUDDILAR ROAD, ULSOOR, WARD NO-90, BANGALORE, PID NO-81-23-31.

DRAWING TITLE:

1603620762-31-12-2019 12-03-11\$\_\$RAMKUMAR

SHEET NO: 1

BHRUHAT BENGALURU MAHANAGARA PALIKE

ASSISTANT DIRECTOR OF TOWN PLANNING (EAST

The plans are approved in accordance with the acceptance for approval by

the Assistant Director of town planning (EAST ) on date:13/01/2020

to terms and conditions laid down along with this building plan approval.

vide lp number: BBMP/Ad.Com./FST/1321/19-20

Validity of this approval is two years from the date of issue.